

#### Public Works Engineering Project Update Public Works Committee

1

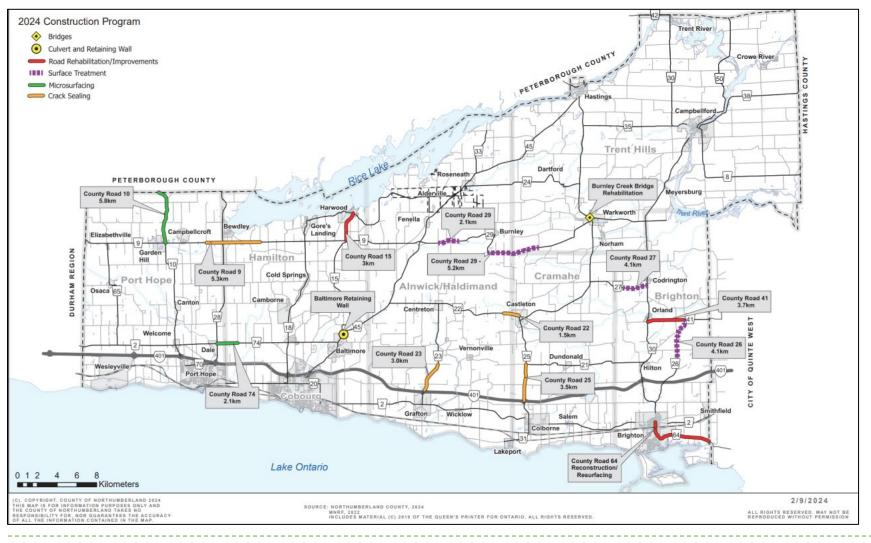
Carol Coleman Associate Director of Engineering, Public Works June 3, 2024



### **Construction Projects**



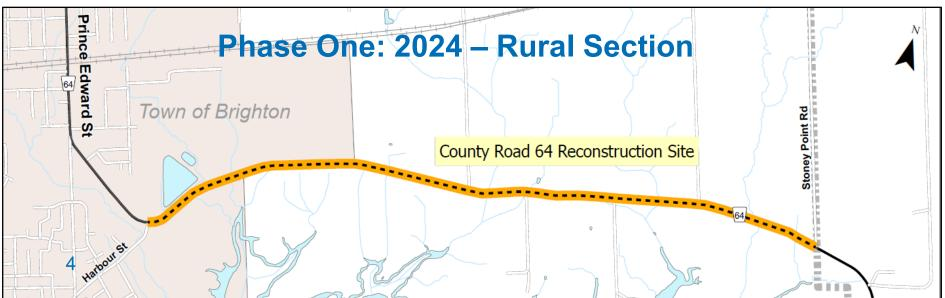
#### **2024 Construction Program**



## CR 64 Reconstruction Brighton



- Joint project with Municipality of Brighton
- Communication plan being developed
- Phase 1 (2024): Rehabilitation from Harbour St. to Stoney Point Road
  - Summer 2024 construction paved shoulders, culvert rehabs or replacement; artificial turtle nesting sites and utility relocation for Phase 2
- Phase 2 (2025): Reconstruction of urban section from Elizabeth St. to Harbour St.
  - 2025 Construction watermain and sanitary sewer replacements; bicycle lanes; new or rehabilitated sidewalks: pedestrian crosswalks; turning lanes and traffic calming measures
- Budget ~ \$9.3 million (County portion)





### 2024 Road Paving



- CR 15: Hamilton Township from CR 9 to CR 18 (3 km)
- CR 41: Brighton from CR 30 to CR 26 (3.7 km)
- CR 50: Trent Hills from 11<sup>th</sup> Line to Trent River Road (5.9 km) (top lift)
- Construction Mid-May to end of September
- Includes1.5 m wide paved shoulders
- Cost ~ \$4.5 million (under budget)





### **Road Preventative Maintenance**




- Microsurfacing (\$640,000, under budget)
  - 5.8 km: Port Hope & Hamilton
- Crack Sealing (\$80,000, under budget)
  - > 13.3 km: Port Hope, Hamilton, Alnwick/Haldimand, & Cramahe
- Surface Treatment (\$800,000)
  - > 13.9 km of County Roads in Alnwick/Haldimand, Cramahe, & Brighton
  - Approximately 100 km of member municipality roads





- Located in Warkworth, CR25 300 m north of CR 29 (Mill St.)
  - Replace asphalt on deck, waterproof deck, repair spalling concrete, replace parapet walls and railings, replace guiderails and restore embankments
- Tendering for summer 2024 construction ~ 10-week closure
- Budget ~ \$800,000






### **Baltimore Retaining Wall**



- Located along CR45 approximately 400 m north of CR15 (Harwood Road) in Baltimore
  - Install sheet pile wall, rebuild portions of gabion wall, install river stone, install rip rap (300m)
- Construction 2024/ 2025
- Cost ~ \$900,000 (under budget)







- Guide rail replacements
- Budget \$200,000
- Existing Guide Rail is reviewed annually (spring) in order to determine improvement requirements and locations
- Construction Fall 2024





# **Design Projects**



Trent River Crossing (Campbellford Bridge)



- 60% design complete, 90% expected fall 2024
  - Trent Hills completing design work for Frank St. & Saskatoon Ave. to coordinate with overall project construction
- Subsurface utility investigation underway
- 2024 to 2025 property acquisitions
- 2025 to 2027 utility relocations and construction
- Design budget ~ \$1.8 million





#### Road & Other Designs



- Class EA and design urban sections of CR 22 & 25 in Castleton (Cramahe)
- Detailed design CR 31 from Front Street to AH Boundary (Cramahe)
- Welcome intersection improvements (Port Hope)
- Master Drainage Plan EA joint project with Cobourg





**Development Charge Projects** 

- Elgin Street West (CR 2) EA Phase IIb Rogers Road to Lovshin/ New Amherst Blvd.
- Elgin Street East (CR 20) widening, detailed design
  D'Arcy Street to Brock Road North
- Elgin Street East and D'Arcy Street intersection improvements, detailed design
- Brook Road North CN/ CP Rail Grade Separation Crossing – EA (to be led by developer)





- Burnley Bridge, CR 29 (Alnwick/ Haldimand)
- Culvert, CR 45, south of CR 22 (AH)
- Culvert, Lot 16, Concession 9 (CR 25 south of Warkworth) (Trent Hills)
- Roseneath Retaining Wall (Alnwick/ Haldimand)
- Elgin Street Retaining Wall (Cobourg)







Peter Deshane Manager of Infrastructure

**Carol Coleman** Associate Director of Engineering

